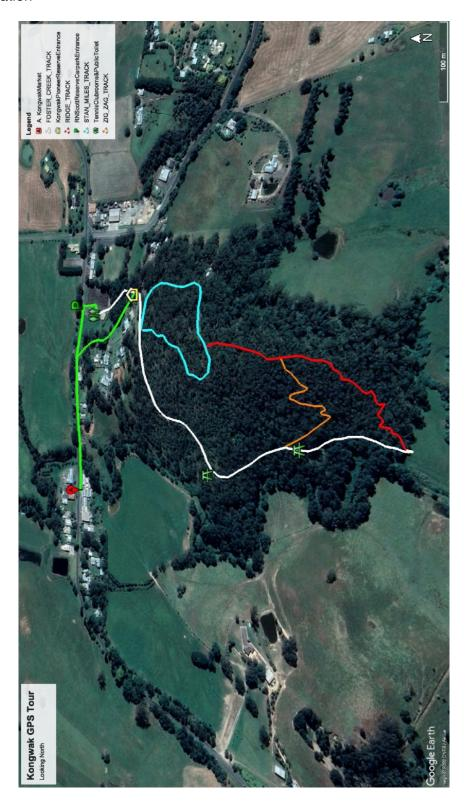
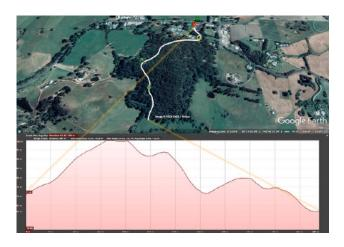
Kongwak Pioneer Reserve

Track Information

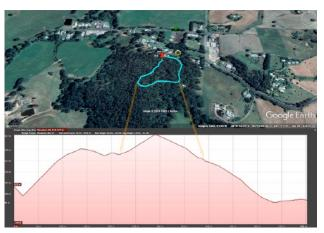


ELEVATION PROFILES



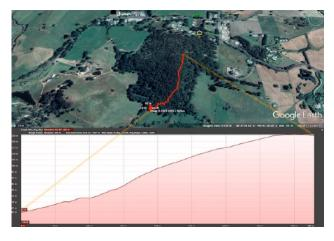
FOSTER CREEK TRACK

Distance: 884 metres Highest point: 100m ASL Lowest point: 62m ASL



STAN MILES TRACK

Distance: 603 metres Highest point: 127m ASL Lowest point: 96m ASL



RIDGE TRACK

Distance: 429metres Highest point: 126m ASL Lowest point: 62m ASL



ZIGZAG TRACK

Distance: 287 metres Highest point: 113m ASL Lowest point: 79m ASL